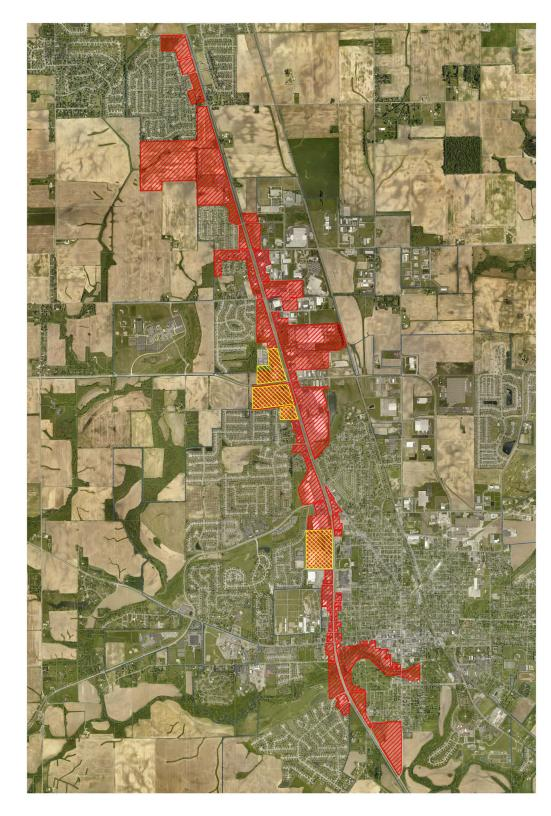


TIF Districts and Integrated Economic Development Areas

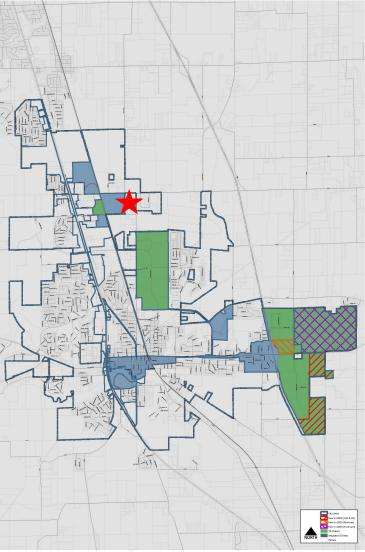
Created by: Alex Getchell - 12/09/2020 City of Franklin Dept. Planning & Engineering





Graham Road Extension—Cold Summit Project New Allocation Area

Added to the Amended and Integrated TIF



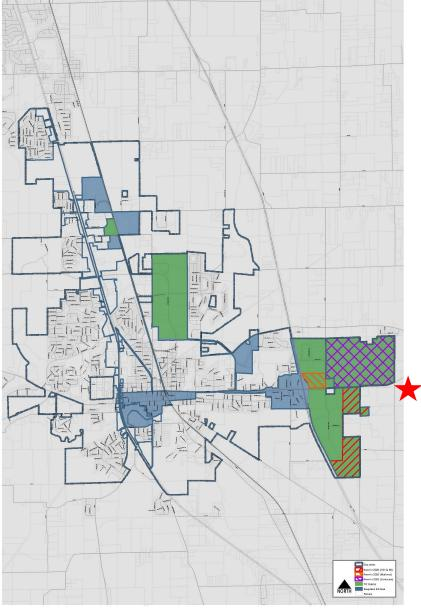
TIF Districts and Integrated Economic Development Areas

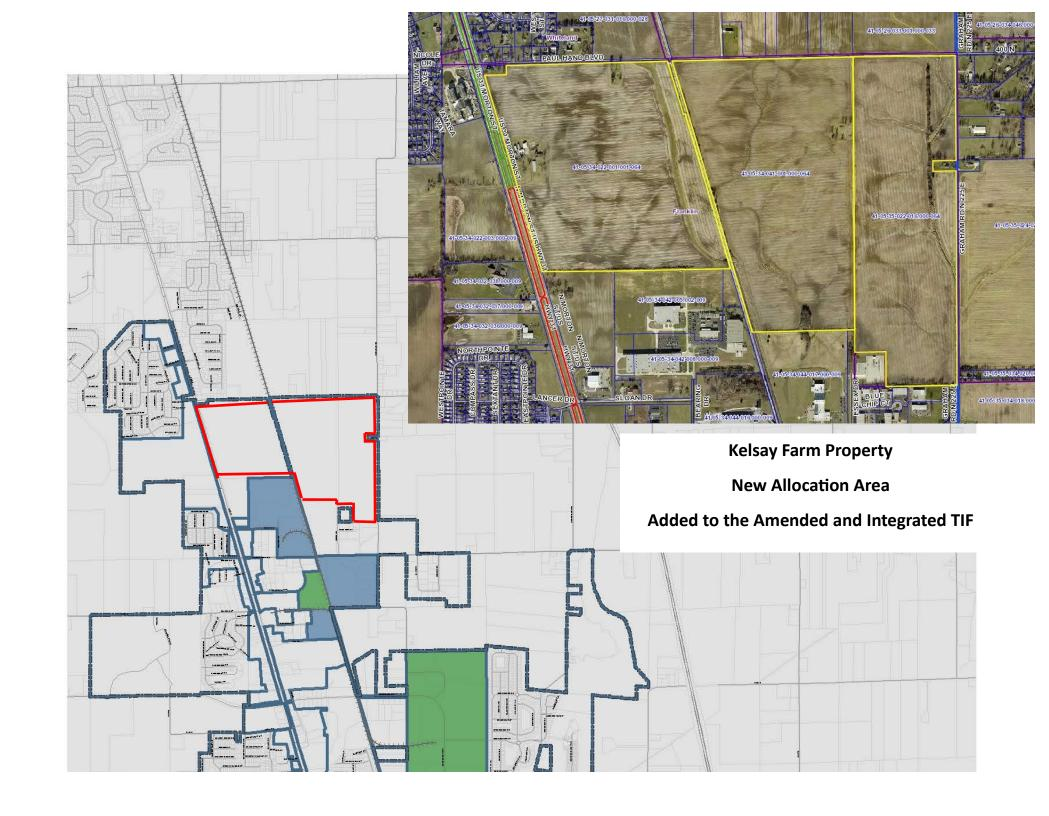


SR 44 & 600 E

New Allocation Area

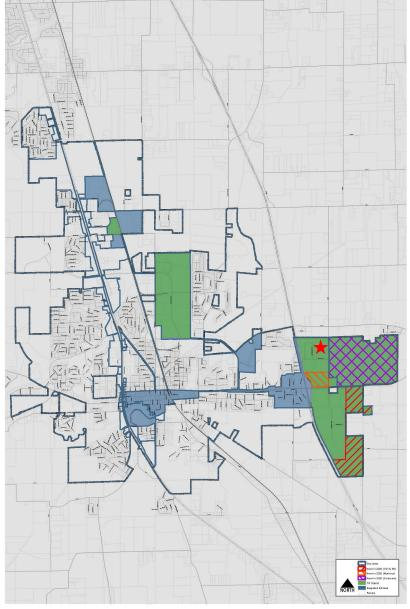
Added to the Amended and Integrated TIF





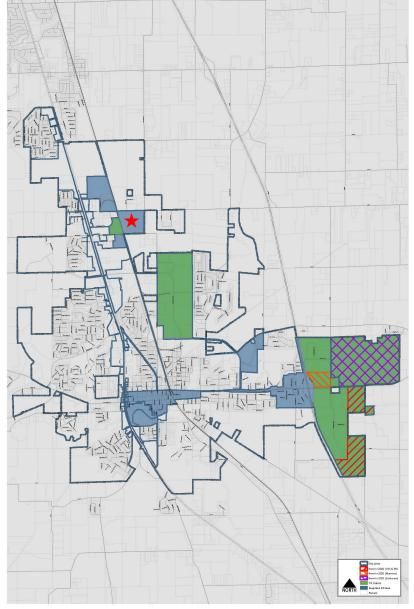


Jim Black Road—Pure Development Remove Parcels to create a New Allocation Area Part of the Amended and Integrated TIF



AND DESCRIPTION OF ESSEXIDR GRAHAMIRD 41-05-34-044-017.000-009 41-05-35-033-017.002-009 41-05-35-033-017.001-009 EARLYWOOD DR/E 300 N 41-08-02-021-009.002-00 41-08-02-022-009-001-009 41-08-02-021-009.005-009 41-08-02-021-009-006-009 Frank in 41-08-02-021-009.004-009 41-08-02-022-002.000-009 41-08-02-024-003.000-009 41-03-02-028-010,000-012 41-08-02-031-006.000

Earlywood Drive—Patriot Products/Laugle Remove Parcels to create a New Allocation Area Add to the US 31 Integrated TIF





Hubler Ford

Franklin US 31 North Amended

Allocation Area

Add to the US 31 Integrated TIF